Anomalously High Surface Water fCO₂ values in the 2014-15 NE Pacific Warm Water "Blob"

PHE LINE ENVIRONMENTAL LIBRAL

Richard A. Feely¹, Catherine E. Cosca¹, Rik Wanninkhof², Denis Pierrot² and N. A. Bond³

¹NOAA Pacific Marine Environmental Laboratory, Seattle WA USA

²NOAA Atlantic Oceanographic and Meteorological Laboratory, Miami, Florida USA

³Joint Institute for the Study of the Atmosphere and Ocean, University of Washington, Seattle WA USA



MISSION STATEMENT

The primary mission of NOAA Surface Ocean Observing Program (SOOP) underway measurements program is to build and sustain a global CO₂ observing system that will respond to the long-term observational requirements of NOAA's Climate Change Program and provide input to international assessments of carbon sources and sinks in the global oceans.

BACKGROUND

In 1992, the NOAA Surface Ocean Observing Program (SOOP) was initiated was initiated by the Climate Observations Division of the NOAA Climate Program as a part of the Global Ocean Observing System. In 2004 we 2004 we expanded our underway fCO₂ measurements on container ships in the Global Oceans. To date we maintain underway fCO₂ measurements in research and container ships in the Atlantic, Pacific and Arctic Oceans.

RECENT NEW RESULTS

Since 2014 SSTs in the Northeast Pacific Ocean (NEP) reached historically high levels exceeding more than 2°C warmer than normal (Figure 1). This mass of anomalously warm water has been centered in the eastern and central North Pacific and, more recently, along the Pacific coast from Canada to Mexico (Bond et al., 2015). Concomitant with the large SST anomalies from January 2014 through May 2015 are higher than normal surface water fCO₂ values (400-450 µatm; Figure 2), which exceed atmosphere values in this region by as much as 60 µatm (Figure 3). These preliminary results indicate the surface water fCO₂ values have changed along the cruise track, causing the region to transition from a carbon dioxide sink to a source during the warm season from March to November. If this mass of anomalously warm water continues to expand these changes to the oceanic carbon sink in the region could have significant implications for the oceanic carbon budget.

Reference: Bond, N. A., M. F. Cronin, H. Freeland, and N. Mantua (2015), Causes and impacts of the 2014 warm anomaly in the NE Pacific. Geophys. Res. Lett., 42, 3414–3420. doi: 10.1002/2015GL063306.

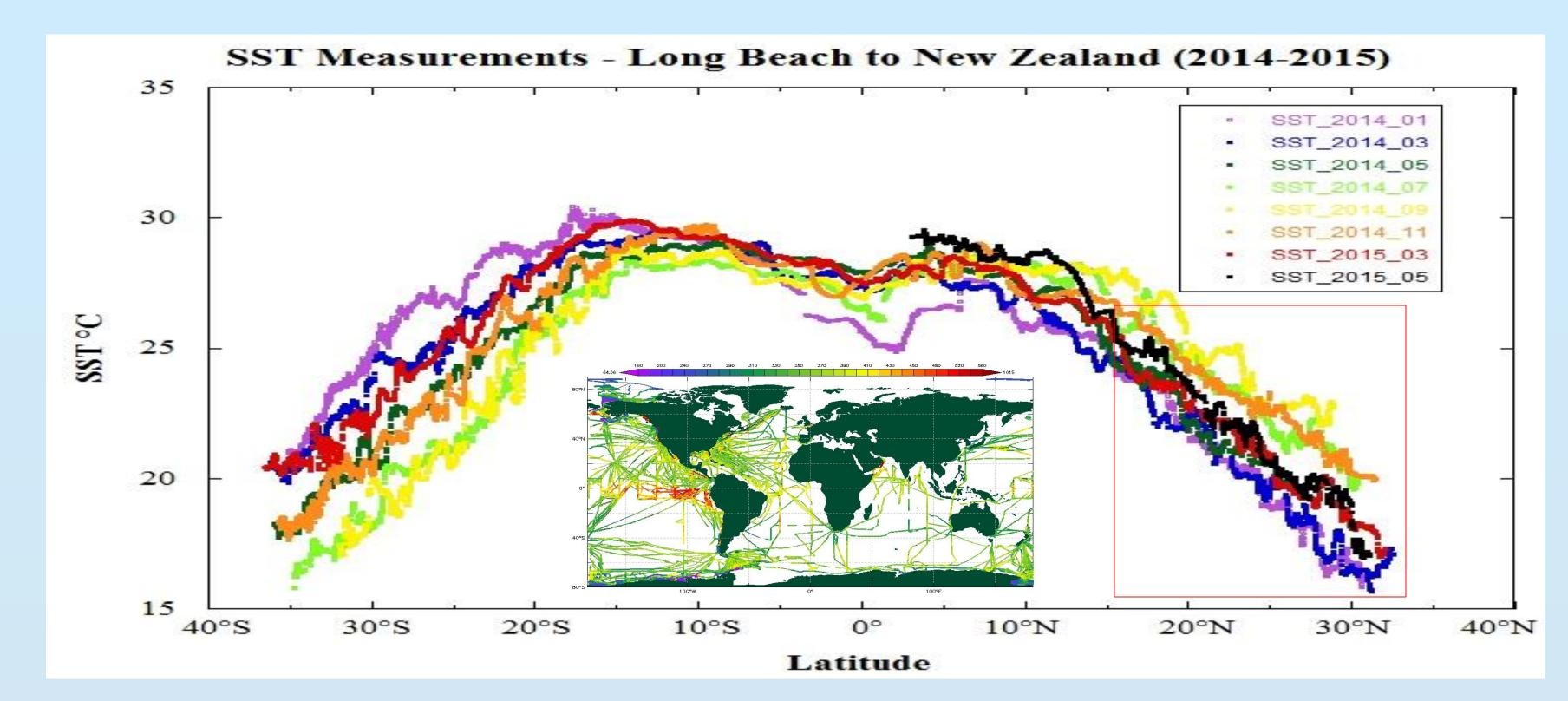


Figure 1. Sea Surface Temperature (SST) from Long Beach to New Zealand.

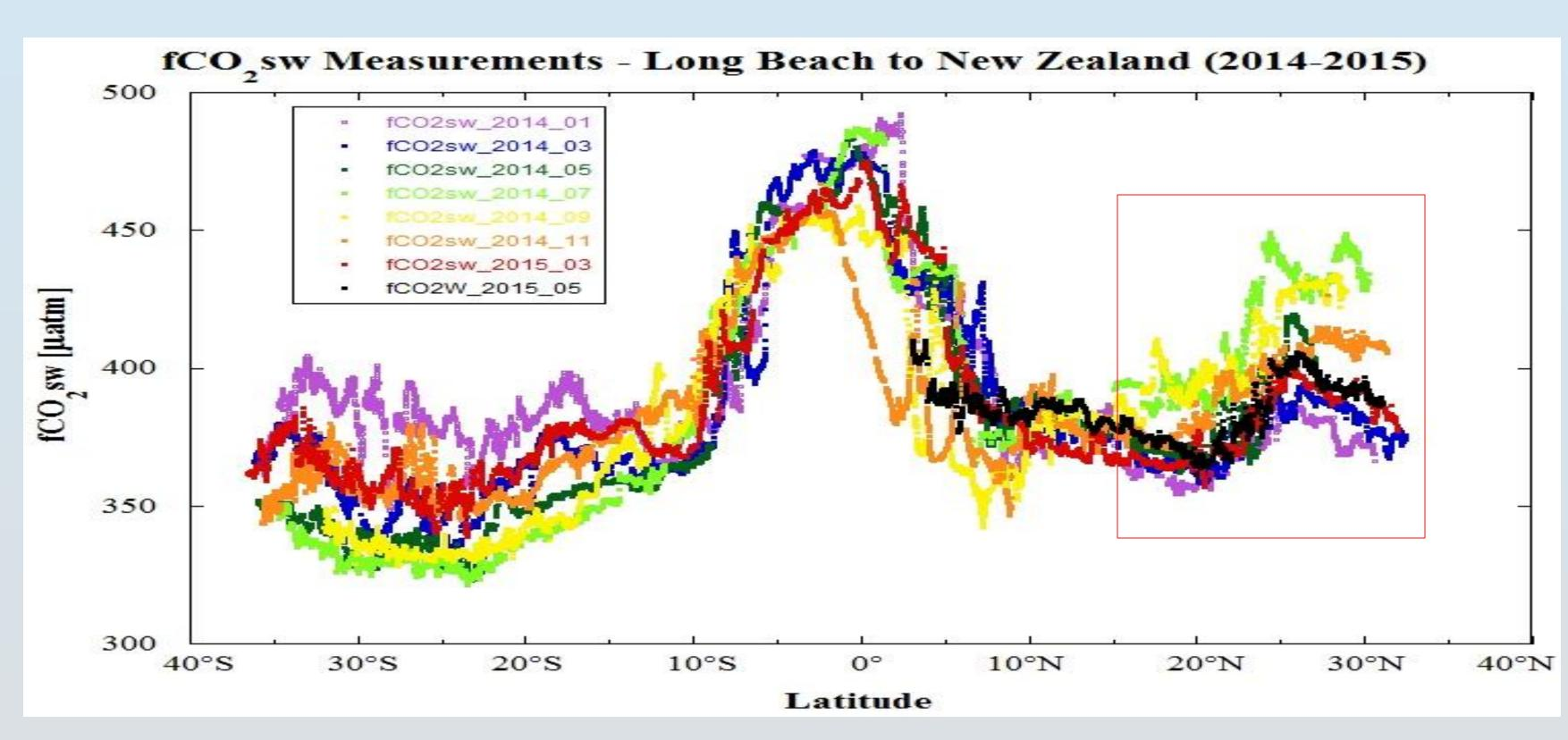


Figure 2. Surface ocean fCO₂ (in µatm) from Long Beach to New Zealand.

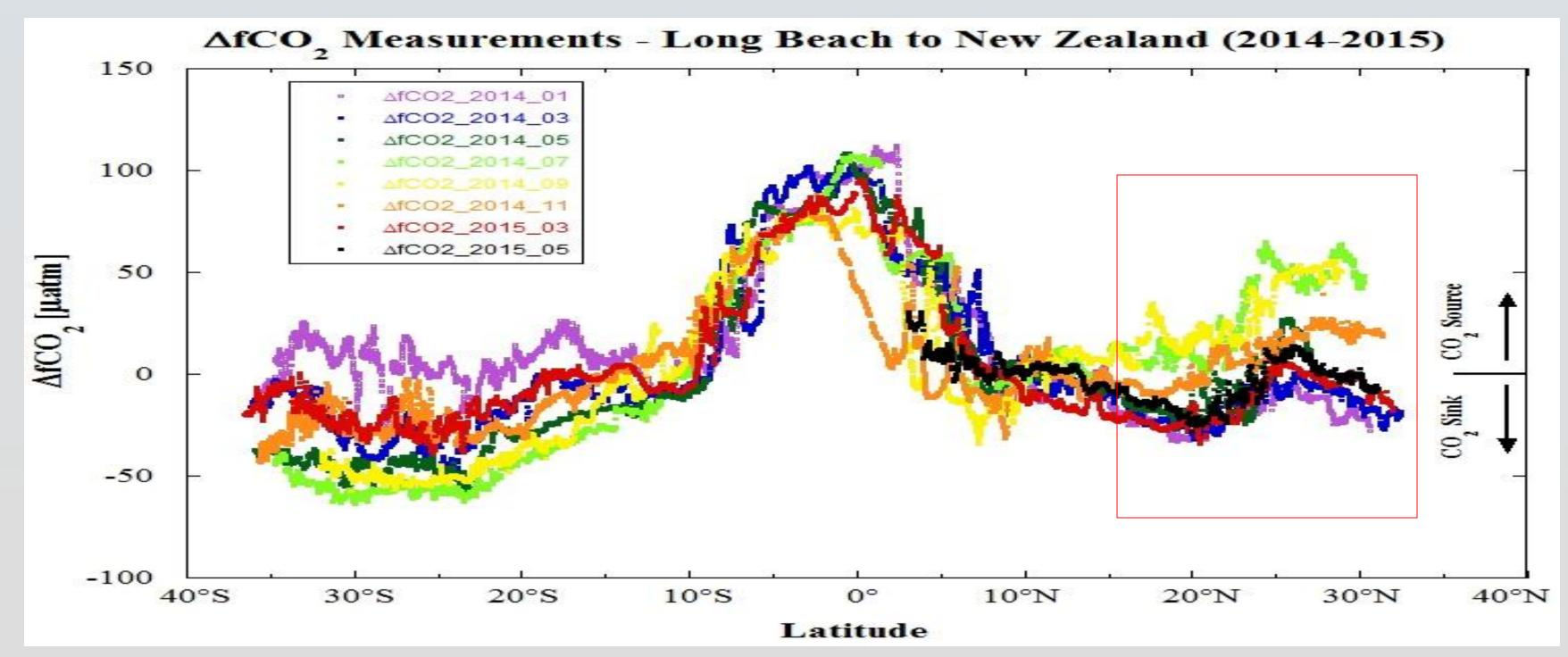


Figure 3. Surface ocean ΔfCO_2 (in μatm) from Long Beach to New Zealand.