

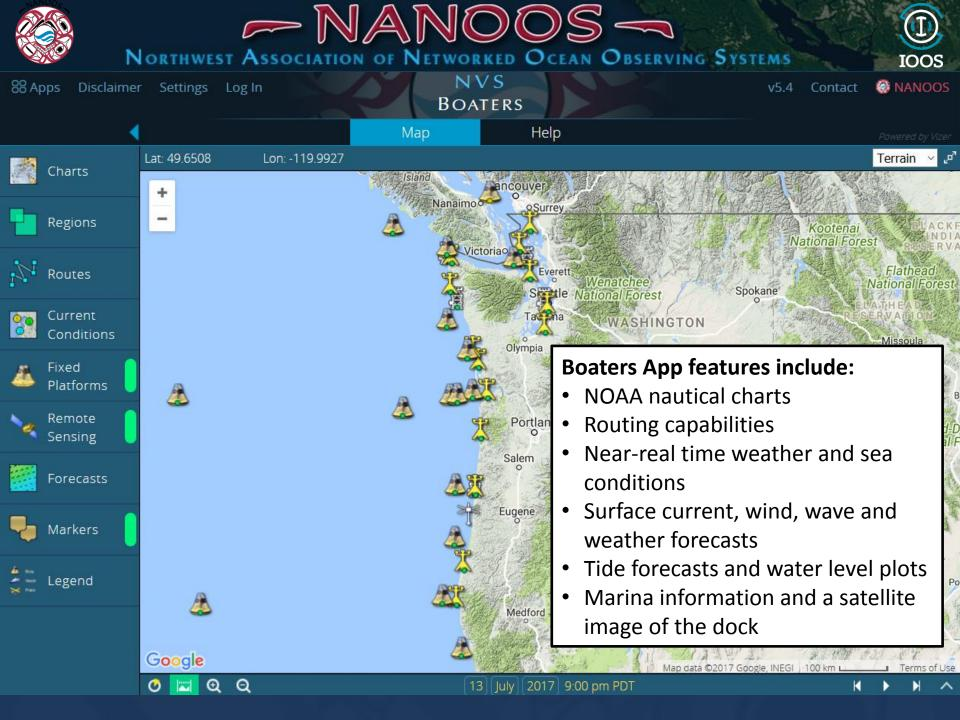


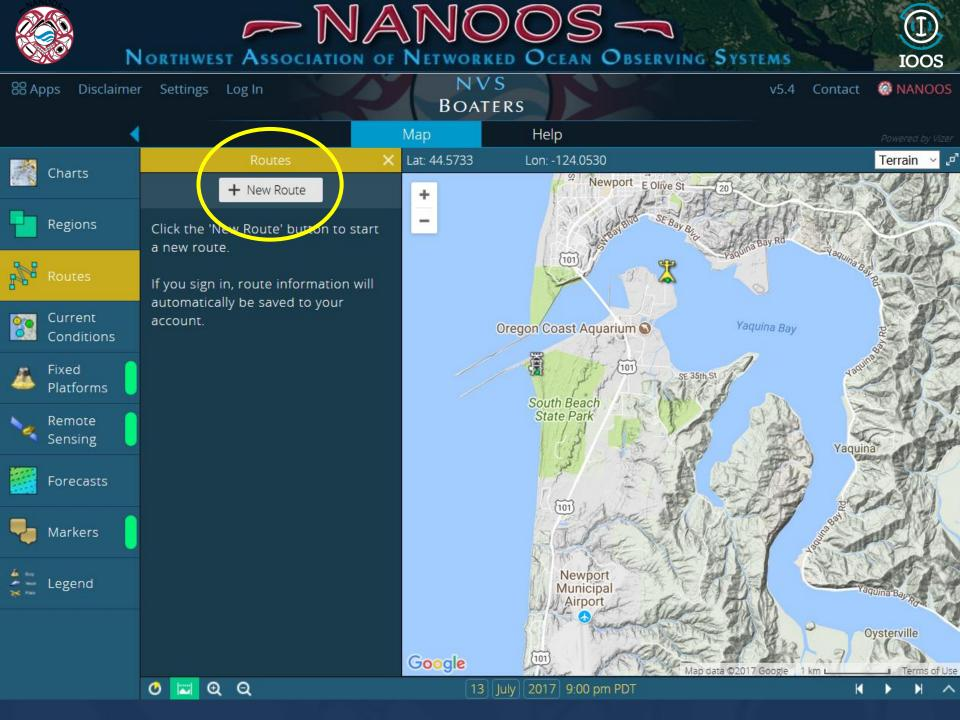


NVS Boaters NVS Maritime Ops

Rachel Wold rwold@uw.edu

NANOOS Workshop, OCCC July 13, 2017









Current 44.60181 Conditions 44.61269 Fixed 44,61929 Platforms 44.62295 Remote 44.62833 Sensing 44.62808 44.62100 Forecasts 44.61697 State Park 44.60853 -124.08611 Markers Total Route Length: 5.2 miles Legend

uina 101 Google Terms of Use Newport K

Ð Q **6**

L Download Route

2017 10:00 pm PDT

IOOS

NANOOS

Terrain

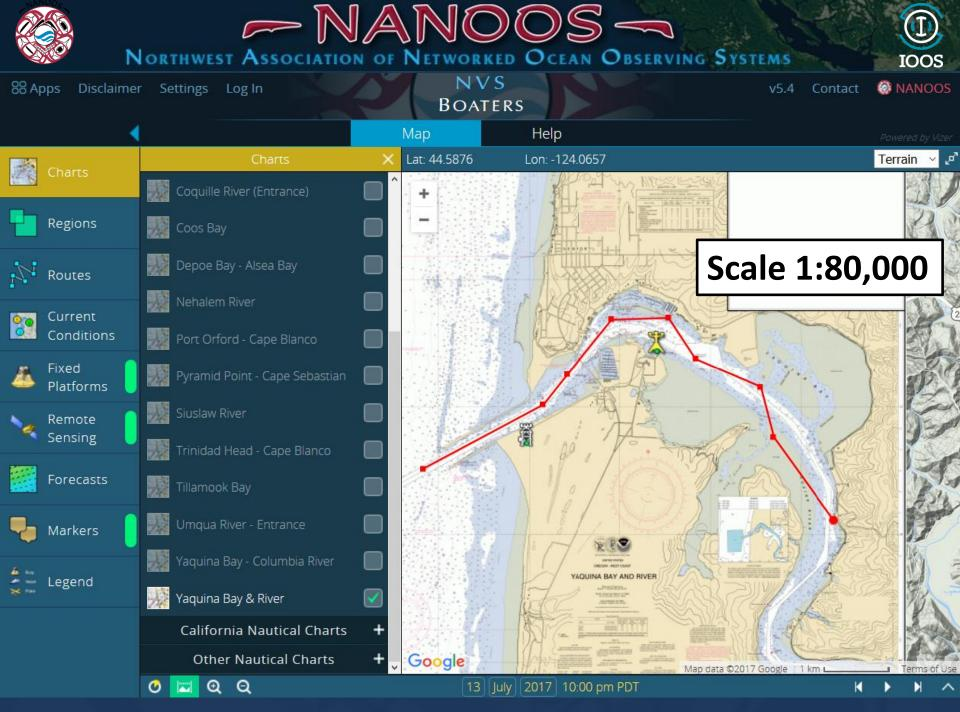
v5.4

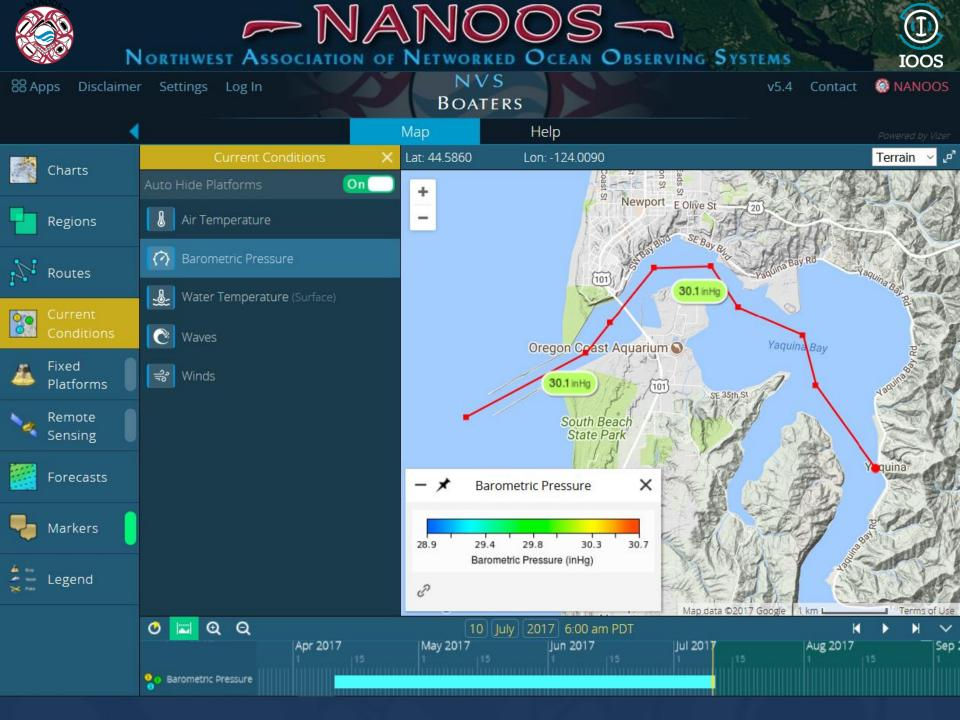
Contact

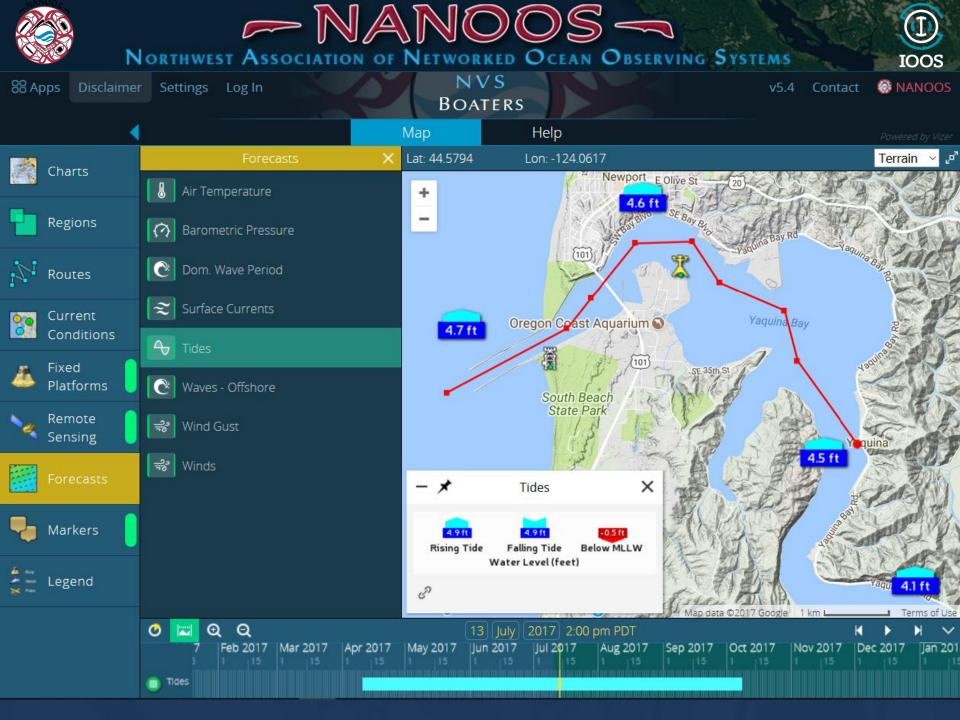
Edit Route

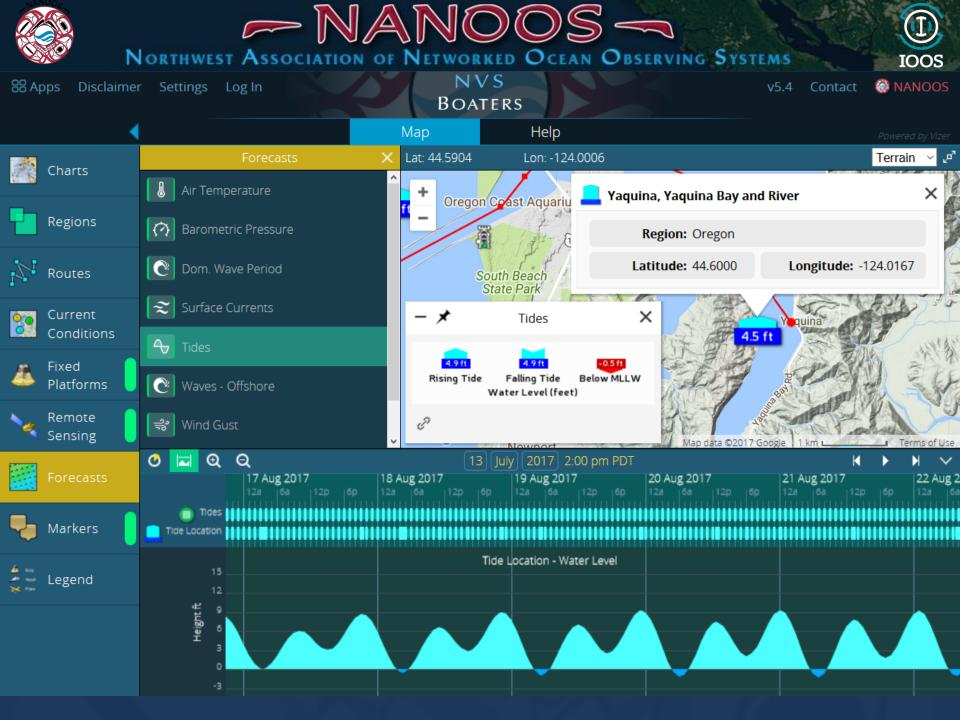
Click and drag on a waypoint to move.

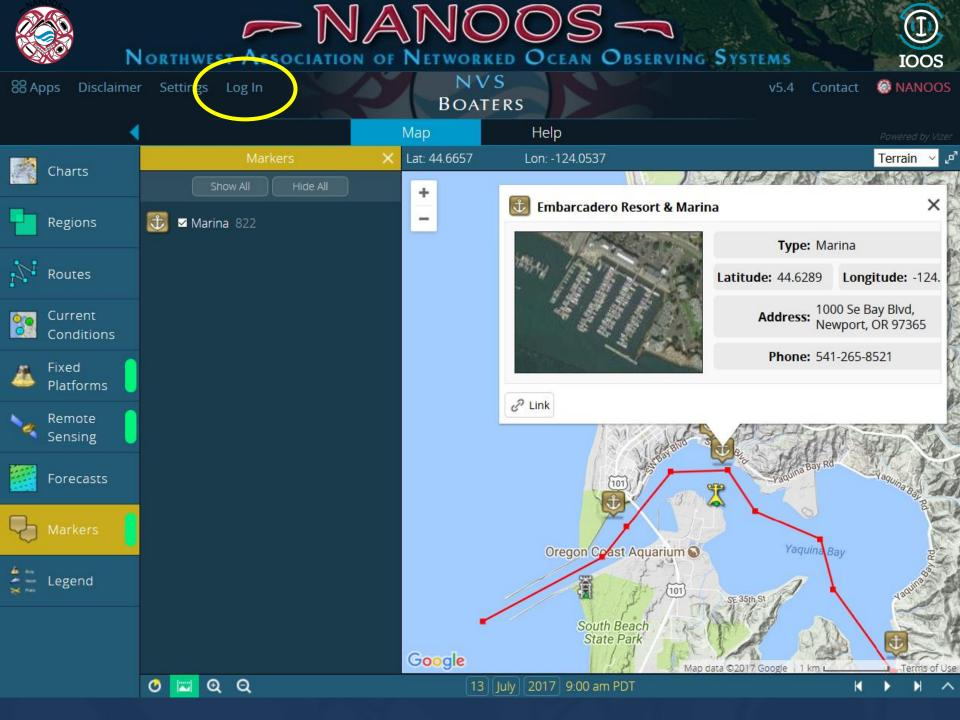
Right-click on a waypoint to delete.




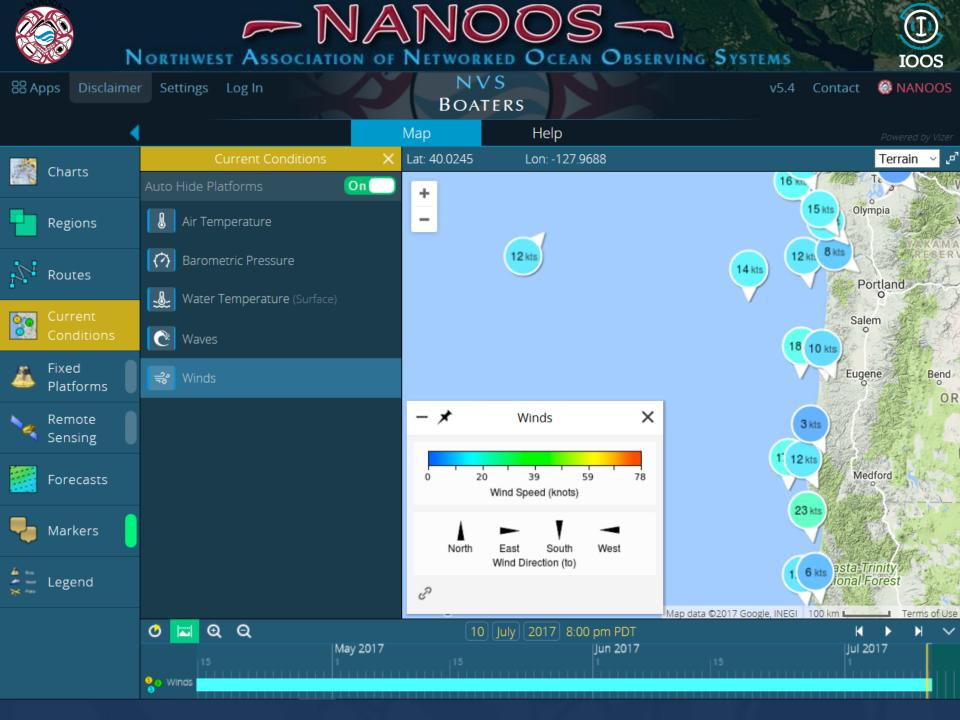


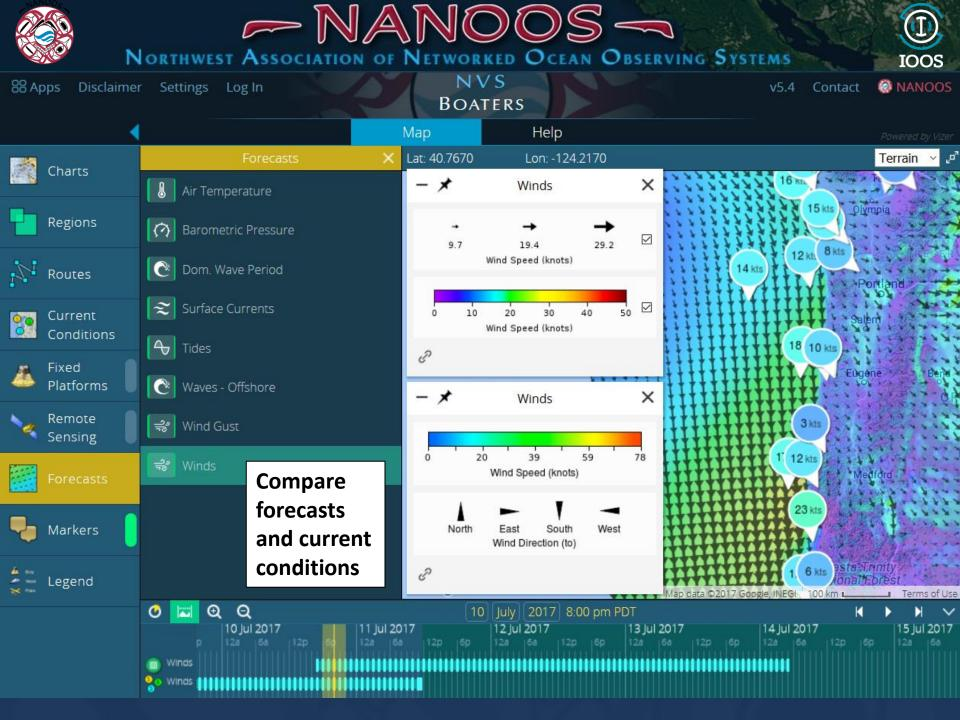


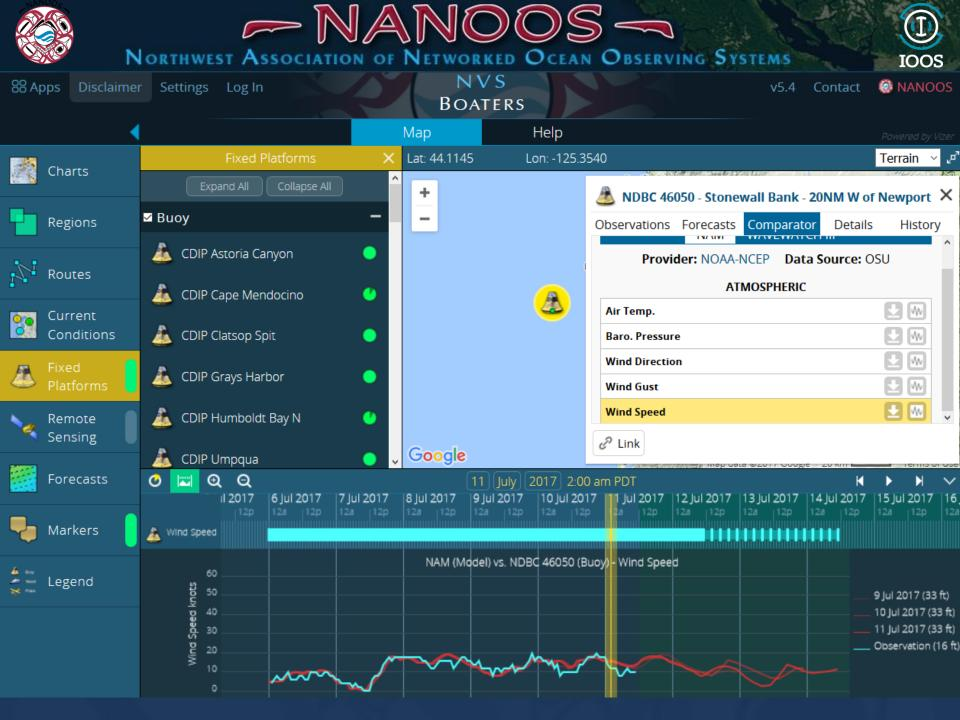


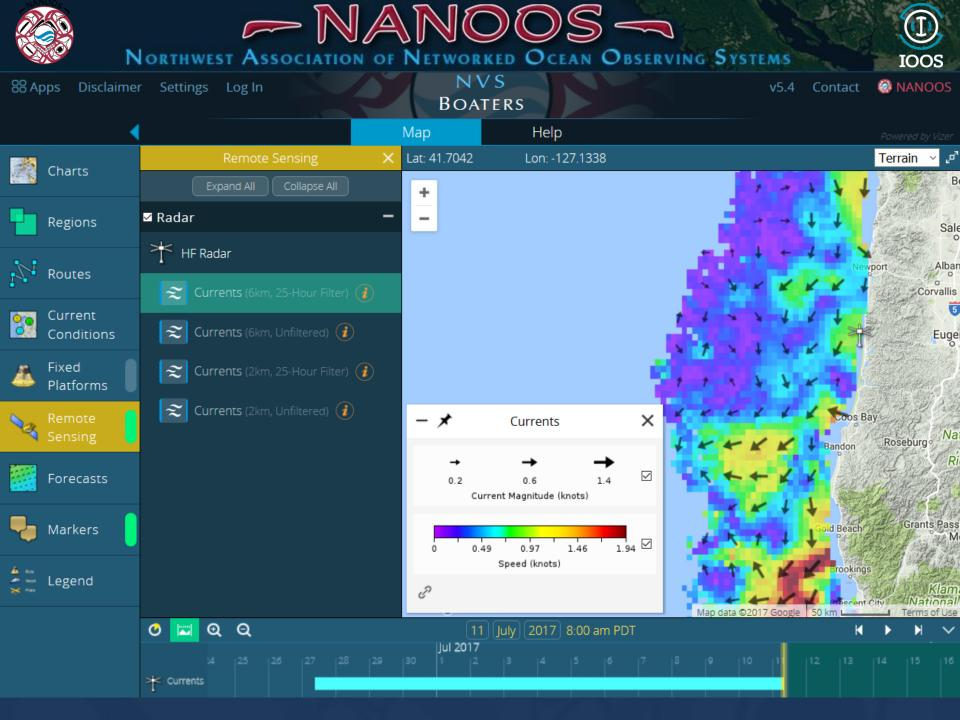




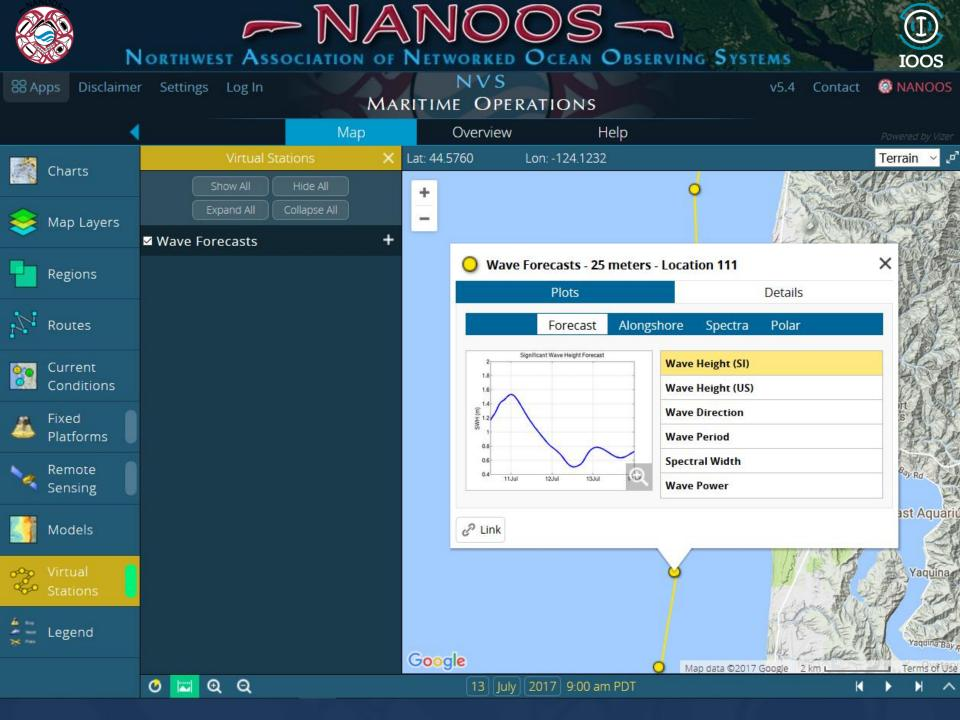


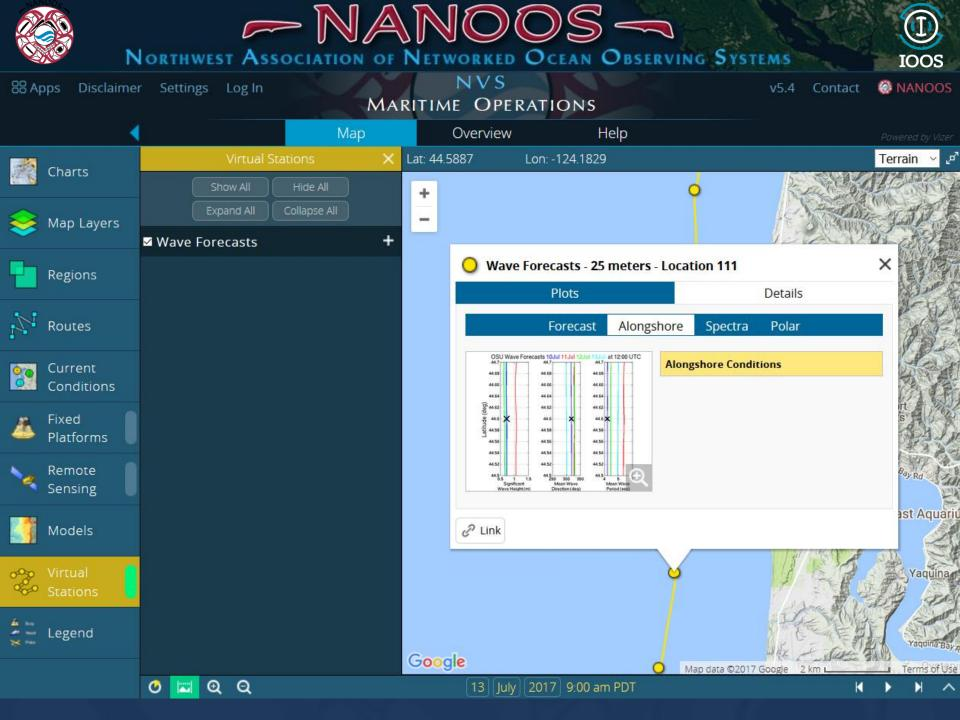








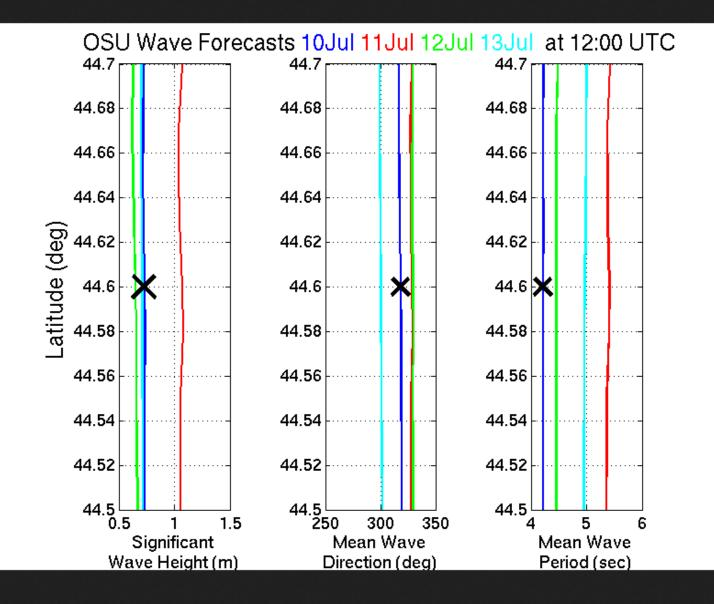






NORTHWEST ASSOCIATION OF NETWORKED OCEAN OBSERVING SYSTEMS











Discussion Questions:

- Is the app giving you the information you need?
- Can you find the information you're looking for? If so, is it presented in a way that is useful?
- Are you using NVS while out on the water or before going out?
- Do you use the "Current Conditions" feature? If so, for what purpose(s)?
- Do you use the "Routes" feature? If so, how?
- Other....